

UNIVERSITY OF CAMBRIDGE INTERNATIONAL EXAMINATIONS General Certificate of Education Advanced Subsidiary Level and Advanced Level

GEOGRAPHY

Paper 2 Advanced Physical Options INSERT

9696/22 October/November 2011

1 hour 30 minutes

READ THESE INSTRUCTIONS FIRST


This Insert contains all the Figures and the Photograph referred to in the questions.

This document consists of **4** printed pages.





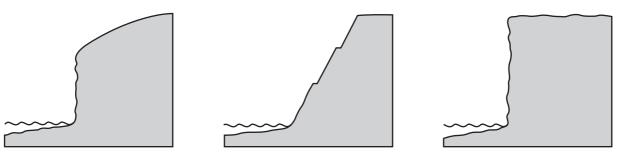
A granite landform in South Africa



PMT

Fig. 1 for Question 3

Three types of cliff profile



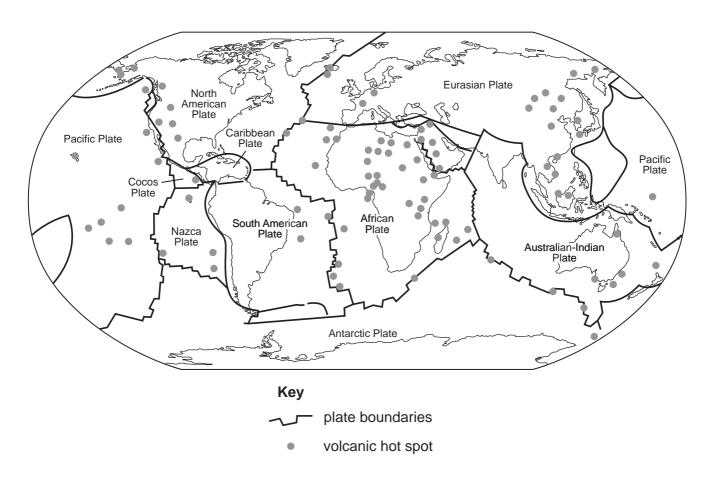
profile A

profile B



Fig. 2 for Question 5

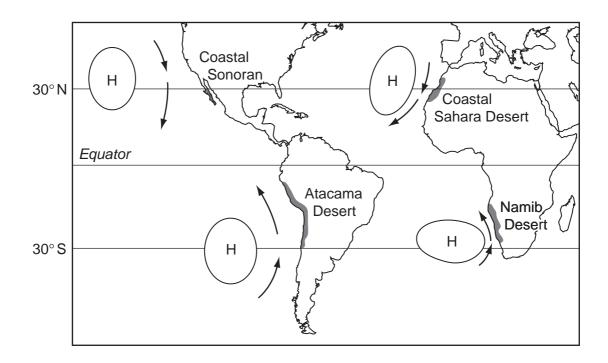
Global distribution of volcanic hot spots



PMT

Fig. 3 for Question 7

Location of some coastal deserts



Permission to reproduce items where third-party owned material protected by copyright is included has been sought and cleared where possible. Every reasonable effort has been made by the publisher (UCLES) to trace copyright holders, but if any items requiring clearance have unwittingly been included, the publisher will be pleased to make amends at the earliest possible opportunity.

University of Cambridge International Examinations is part of he Cambridge Assessment Group. Cambridge Assessment is the brand name of University of Cambridge Local Examinations Syndicate (UCLES), which is itself a department of the University of Cambridge.